DEUEL COUNTY, SD I 320 +/- ACRES

FOR SALE

Put Your Bid In Today!



CANADA STATE AND STATE

140.048

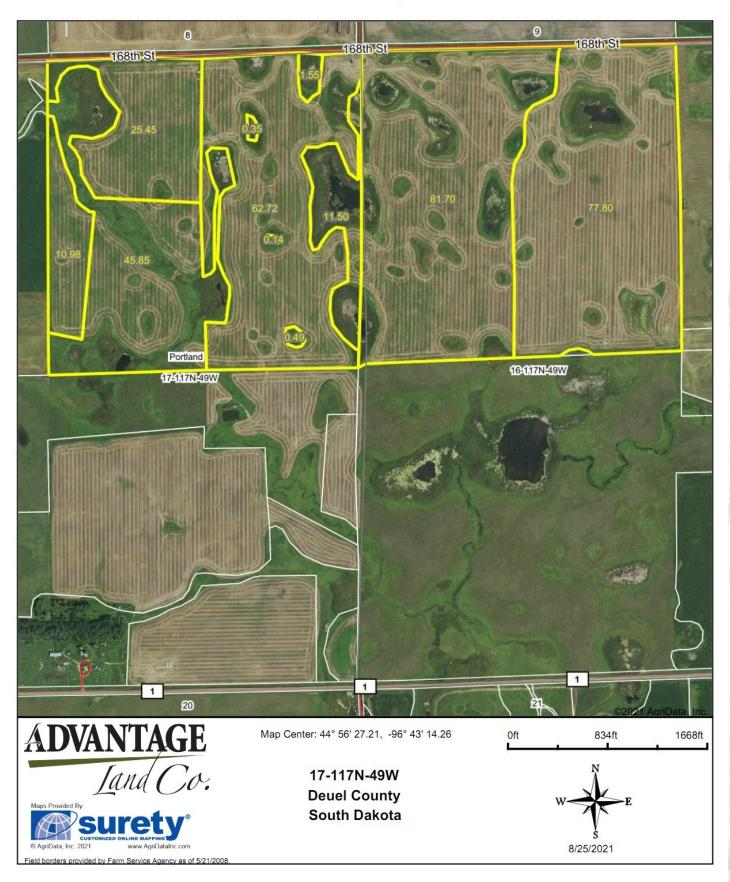


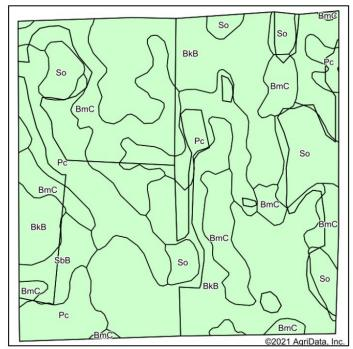
South Datoin ANAA

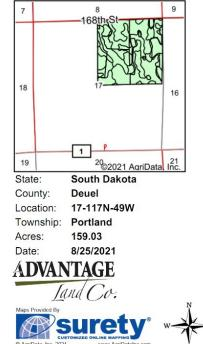
605.692.2525 AdvantageLandCo.com

Aerial Map

SERVICE AND A DESCRIPTION OF A DESCRIPTI





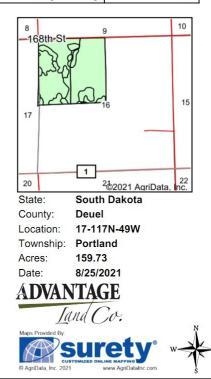


1.161 1921.07

	62.1								
SbB	Sinai silty clay, 2 to 6 percent slopes	5.29	3.3%	Ille	71				
So	Southam silty clay loam, 0 to 1 percent slopes	16.33	10.3%	VIIIw	10				
BmC	Barnes-Svea-Buse loams, 2 to 9 percent slopes	33.18	20.9%	Ille	64				
Pc	Parnell-Vallers complex	33.48	21.1%	Vw	40				
BkB	Barnes-Svea loams, 1 to 6 percent slopes	70.75	44.5%	lle	83				
Code	Soil Description	Acres	Percent of field	Non-Irr Class *c	Productivity Index				
Area Symbol: SD039, Soil Area Version: 23									
Soils data provided by USDA and NRCS.									

100

*c: Usina Capabilities Class Dominant Condition Addregation Method



Area Symbol: SD039, Soil Area Version: 23								
Code	Soil Description	Acres	Percent of field	Non-Irr Class *c	Productivity Index			
BkB	Barnes-Svea loams, 1 to 6 percent slopes	108.49	67.9%	lle	83			
BmC	Barnes-Svea-Buse loams, 2 to 9 percent slopes	30.78	19.3%	llle	64			
Pc	Parnell-Vallers complex	11.83	7.4%	Vw	40			
So	Southam silty clay loam, 0 to 1 percent slopes	8.63	5.4%	VIIIw	10			
	72.2							
So	So Southam silty clay loam, 0 to 1 percent slopes 8.63 5.4% VIIIw Weighted Average							

*c: Using Capabilities Class Dominant Condition Aggregation Method

FARMERS I INVESTORS I HUNTERS CLASS II SOIL ON 320+/- CONTIGUOUS ACRES

Legal: NW4 Sec.16-T117N-R49W & NE4 Sec.17-T117N-R49W, Portland Twp, Deuel County, South Dakota

Location: From Kranzburg: East on Hwy 212 for 7.5 miles, North on Co. Rd. 443 for 4 miles, East on 168th Street for 2 miles. Land is on the South side.

List Price: \$4,175/Acre

Taxes: \$4,531.08

Owners: Wetlands America Trust, Inc.

Total Acres: 320+/-



- Excellent Location
- 83% Soil PI
- Prime Wildlife Habitat

Broker's Notes:

320+/- contiguous acres located 20 minutes east of Watertown is now available for you to farm & hunt in 2022! With 267.26 FSA Cropland Acres mainly equipped with Class II soil displaying an 83% PI, this offering is abundant for the American farmer and investor. This property does not just have the ability o earn an income, but also is an attraction for a variety of wild game and outdoor activities with many cattail sloughs, grass waterways, trees, and wetlands naturally situated throughout. There is a Waterfowl Management Rights Easement that covers this property with a gently rolling topography and good access from 168th St., just 4 miles North of US HWY 212. If you are looking for a place for yourself, children, family, and friends to enjoy a healthy hobby in the great South Dakota outdoors while earning an income, buy this black dirt in the Prairie Pothole Region and watch it's many facets enrich your life!

Terms:

Cash sale, sold as is. Not responsible for accidents. Sold subject to USFWL Waterfowl Management Right Easements.



SOUTH DAKOTA & MINNESOTA LAND BROKERS 605.692.2525







605.692.2525 AdvantageLandCo.com