HAND COUNTY, SD | 318.96+/- ACRES

LAND FOR RENT

SEALED BIDS DUE: FRIDAY, FEBRUARY 9TH BY 12PM

PUT YOUR BID IN TODAY!











ADVANTAGE EXPOSE YOUR DIRT

605.692.2525 AdvantageLandCo.com

Cropland for Rent!

SEALED BIDS DUE: FRIDAY FEBRUARY 9TH BY 12PM

Take Advantage of this 1 year lease opportunity, just North of Miller, SD, located just a few miles east of State Hwy 45. This tract of land has 318.96 contiguous acres, approximately 292+/- current cropland acres with a cropland soil productivity index of 82.7%, comprised mainly of Class II soil. FSA reports a total of 308.66 cropland acres with base acres of 96.4, base acres comprised of 53.9 corn base with a 123 bu PLC yield, a 23.4 soybean base with a 38 bu PLC yield, and a 18.2 barley base with a 36 bu PLC yield. With this amount of quality cropland acres, you won't find an opportunity like this anytime soon! Take *Advantage* and put your bid in today!

Details:

Tillable Acres: 292 +/- acres - Bid as a unit

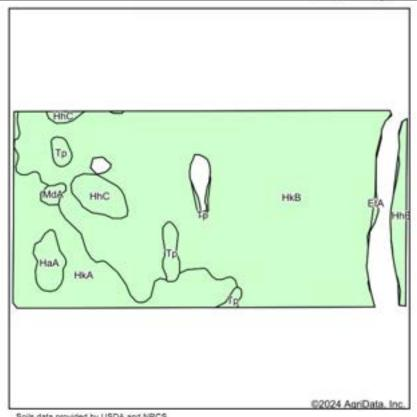
Legal: S 1/2 Sec. 29-T115N-R67W Carlton Twp Hand County, SD.

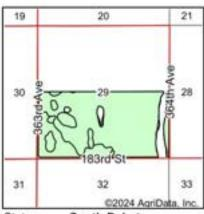


Overall Aerial Map



Cropland Soil Map





State: South Dakota

County: Hand

Location: 29-115N-67W

Township: Carlton Acres: 292.02 Date: 1/3/2024







Soils data provided by USDA and NRCS.

Code	Soil Description	Acres	Percent of field	Non-in Class to	Productivity Index
HkB	Houdek-Prosper loams, 1 to 6 percent slopes	215.59	73.8%	lle	84
HkA	Houdek-Prosper loams, 0 to 2 percent slopes	44.82	15.3%	lic lic	88
HHC	Houdek loam, 6 to 9 percent slopes	8.37	2.9%	lle	64
HHB	Houdek loam, 2 to 6 percent slopes	7.90	2.7%	lle	81
Тр	Tetorika silt loam, 0 to 1 percent slopes	6.88	2.4%	IVw	56
HaA	Davison loam, nearly level	5.67	1.9%	lle	78
MdA	Dudley-Jerauld silt loams, 0 to 2 percent slopes	1.55	0.5%	IVs.	28
EtA	Durrstein silty day loam, nearly level	1.24	0.4%	Vis	30
B	A STATE OF THE STA	autori - 45 - 7	Weighted Average	2.10	82.7

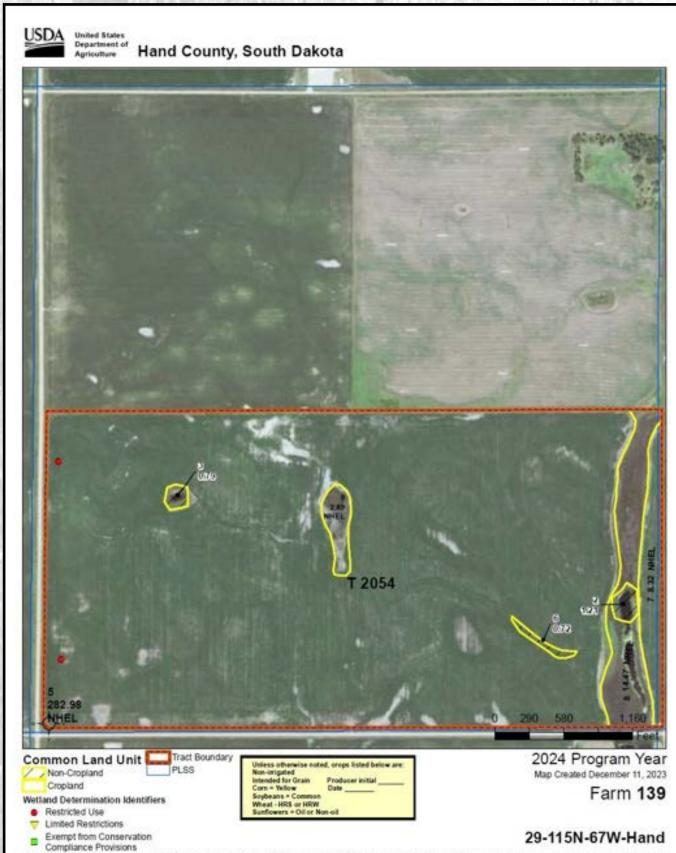
*c: Using Capabilities Class Dominant Condition Aggregation Method







FSA Map



United States Department of Agriculture (USDA) Farm Service Agency (FSA) maps are for FSA Program administration only. This map does not represent a legal survey or reflect actual convership; rather it depicts the information provided directly from the producer and/or National Agricultural Imagery Program (NAIP) imagery. The producer accepts the data 'as is' and assumes all risks associated with its use. USDA-FSA assumes no responsibility for actual or consequential damage incurred as a result of any user's reliance on this data outside FSA Programs. Wettand identifiers do not represent the size, shape, or specific determination of the area. Refer to your original determination (CPA-026 and attached maps) for exact boundaries and determinations or contact USDA Natural Resources Conservation Service (NRCS).

FSA 156

SOUTH DAKOTA

HAND

United States Department of Agriculture

Form: FSA-156EZ

See Page 2 for non-discriminatory Statements.

Farm Service Agency

Abbreviated 156 Farm Record

FARM: 139

Prepared: 1/3/24 8:45 AM CST

Crop Year: 2024

Operator Name

CRP Contract Number(s) : None Recon ID : None Transferred From : None ARCPLC G/I/F Eligibility : Eligible

			F	arm Land D	ata				
Farmland	Cropland	DCP Cropland	WBP	EWP	WRP	GRP	Sugarcane	Farm Status	Number Of Tracts
311.38	308.66	308.66	0.00	0.00	0.00	0.00	0.0	Active	1
State Conservation	Other Conservation	Effective DCP Cropland		Double Cropped		CRP	MPL	DCP Ag.Rel. Activity	SOD
0.00	0.00	308.66	3	0.	00	0.00	0.00	0.00	0.00

Crop Election Choice			
ARC Individual	ARC County	Price Loss Coverage	
None	CORN, SOYBN, BARLY	None	

DCP Crop Data				
Crop Name	Base Acres	CCC-505 CRP Reduction Acres	PLC Yield	HIP
Com	53.90	0.00	123	0
Soybeans	24.30	0.00	38	0
Barley	18.20	0.00	36	
TOTAL	96.40	0.00		





517 6th St Brookings, SD 57006 605.692.2525 Office 605.692.2526 Fax Info@AdvantageLandCo.com AdvantageLandCo.com

Sealed Bid Offer Form

Please Attach a Lender Letter Credit of Approval & Operation Overview

Deadline: 12:00 PM (CST) on Friday, February 9th, 2024

1 Year Lease Opportunity for 2024 Season

Payment Due Date: Mar Cropland Amount of C	The second of th	x <u>292+/- Acres</u>	Total \$				
Name & Title:							
Bidder is: () Individual	() Partnership	() Trustee () Co	orporation				
Street Address:							
City, State, Zip Code:							
Phone:Email:							
Signature		Signature					
Return this form to Advantage Land Company by email or mail.							

Thank You For Your Interest!

EXPOSE YOUR DIRT



SOUTH DAKOTA & MINNESOTA

LAND BROKERS

605.692.2525

CALL TODAY!

Thank you for your interest!









ADVANTAGE

Iand Co.

EXPOSE YOUR DIRT

605.692.2525 AdvantageLandCo.com